IIN	YO COUNT	Y CA.	•	GKU		Turn ment	UIDE
	Name	Phone	Sites	Season	Elevation		Comments
A = Accessible	1. Mosquito Flat Trailhead	760-873-2500	10	June-Oct.	10,100	1	F/NW/C/USFS
C = Concessionaire Operated	2. Rock Creek Lake Group 3. Rock Creek Lake	760-873-2500 760-873-2500	28	June-Oct. May-Sept.	9,700 9,600	7	C/R/USFS 22'/C/USFS
DS = Dump Station	4. Horton Creek	760-873-2300	49	May-Oct.	4,900	14	BLM - Bishop Field Offic
E = Electric	5. Pleasant Valley Pit	760-872-5000	75	All Year	4,400	60	NW/BLM - Bishop Field Offi
EW = Electric and Water	6. Brown's Millpond	760-873-5342	72	3/1-11/1	4,300	14	EW/S/PRIVATÉ
F = Walk-in	7. Pleasant Valley	760-873-5577	75	All Year	4,100	14	INYO CO
FULL = Full Hook-ups	8. Paiute Palace Casino	760-872-3547 760-873-7616	20 103	All Year All Year	4,200 4,200	30	RVS ONLY/PRIVATE FULL/S/PRIVATE
GR = Group Reservations Only	9. Highlands RV Park 10. Eastern Sierra Tri-Co. FG	760-873-7610	42	All Year	4,140		FULL/S/R/STATE
H = Equestrian	11. J. Diamond Mobile Ranch	760-872-7341	20	All Year	4,140		FULL/S/PRIVATE
NW = No Water	12. Shady Rest Trailer Park	760-873-3430	1-5	All Year	4,140		FULL/S/PRIVATE
R = Reservable	13. Brown's Town	760-873-8522	150	3/1-11/30	4,100		EW/PRIVATE
S = Showers	13.5 Bishop Elks Lodge RV Park 14. Bitterbrush Campground	760-873-3221 760-873-2500	6 30	April-Oct. All Year	4,300 6,800	14	EW/R/Members & Guest FS/NW IN WINTER/A
VT = Vault Toilets	15. Big Trees	760-873-2500	16	May-Oct.	7,400	7	22'/C/USFS
v I – vault Ionets	16. Intake 2	760-873-2500	16	May-Oct.	8,200	7	F/C/USFS
	17. Forks	760-873-2500	21	May-Oct.	7,800	7	22'/C/USFS
Some BLM Opening dates	18. Four Jeffrey	760-873-2500	104	May-Oct.	8,100	7	C/DS/A/R/USFS
dependent on deer migration-	19. Bishop Park Group	760-873-2500 760-873-2500	21	May-Oct.	8,200 8,200	7	NO RVS/R/USFS 22'/C/USFS
contact BLM (760-872-5000)	20. Bishop Park 21. North Lake	760-873-2500	11	May-Oct. June-Sept.	9,300	7	NO RVS/C/USFS
All Campground openings	22. Sabrina	760-873-2500	18	May-Sept.	8,900	7	22'/C/USFS
and closings are approximate	23. Creekside RV Park	760-873-4483	49	4/28-10/31	8,300		FULL/S/PRIVATE
and subject to weather	24. Mountain Glen	760-873-2500	5	May-Sept.	8,500	7	NW/C/USFS
conditions-All information	25. Table Mountain Group	760-873-2500	1	May-Sept.	8,800	#	NO RVS/NW/C/R/USFS
subject to change-Call	26. Willow 27. Parcher's Resort	760-873-2500 760-873-4177	7	May-Sept. 5/24-10/15	9,000 9,290	7	22'/NW/C/USFS 40'/FULL/S/PRIVATE
numbers listed for updates	28. Keough's Hot Springs	760-872-4670	10	All Year	4,200		EW/S/PRIVATE
and more information-	29. Grandview	760-873-2500	23	AprNov.	8,600	14	22'/NW/USFS
	30. Baker Creek	760-873-5577	43	All Year	3,900	15	INYO CO
Don't take an RV longer	31. Glacier View	760-872-6911	40	All Year	4,000	15	EW/S/PRIVATE
than footage listed into	32. Sage Flat 33. Upper Sage Flat	760-873-2500 760-873-2500	28 20	May-Oct. May-Oct.	7,400 7,600	14 14	20°/C/A/USFS 20°/C/R/USFS
campgrounds with length	34. Palisade Group	760-873-2500	1	June-Sept.	8,600	7	C/R/USFS
restrictions. Be aware that	35. Clyde Glacier Campground	760-873-2500	1	June-Sept.	7,490	14	VT/USFS
there may be only 1-2 sites for	36. Big Pine Creek	760-873-2500	30	May-Oct.	7,700	14	22'/C/R/A/USFS
maximum length RVs in each	37. Glacier Lodge	760-938-2837	10	4/15-11/15	8,000		30'/FULL/S/PRIVATE
campground with maximum	38. Tinnemaha Creek 39. Taboose Creek	760-873-5577 760-873-5577	35 35	All Year All Year	3,900 3,900	15 15	NW/INYO CO NW/INYO CO
length listings.	40. Goodale Creek	760-872-5000	43	4/14-11/01	4,000	14	BLM - Bishop Field Office
	41. Fort Independence	760-878-2483	48	All Year	3,900		FULL/S/PRIVATE
(If you have an RV, call	42. Independence Creek	760-873-5577	25	All Year	3,800	15	30°/INYO CO
ahead for road conditions	43. Grey's Meadow, Upper & Lower	760-876-6200	87	May-Oct.	6,100	14	40'/C/R/USFS
	44. Onion Valley 45. Sierra View MH/RV Park	760-876-6200 760-876-5313	29 20	June-Sept. All Year	9,200 4,000	14	25'/C/R/USFS FULL/S/PRIVATE
to those campgrounds and	46. Portagee Joe	760-873-5577	20	All Year	3,700	14	INYO CO
for available RV parking	47. Lone Pine	760-876-6200	43	May-Oct.	6,000	14	C/R/USFS
at trailheads, walk-in	48. Lone Pine Group	760-876-6200	1	May-Oct.	6,000	2.0	C/R/USFS
campground, etc.).	49. Whitney Portal	760-876-6200	43	May-Oct.	8,100	14	16'/C/R/A/USFS
	50. Whitney Portal Group 51. Whitney Trailhead	760-876-6200 760-876-6200	3 25	May-Oct. May-Oct.	8,100 8,300	1	C/R/USFS F/C/USFS
For Reservable USFS	52. Tuttle Creek	760-872-5000	83	All Year	5,100	14	BLM - Bishop Field Offic
Campgrounds	53. Diaz Lake	760-873-5577	100	All Year	3,700	15	C/R/INYO CO
www.recreation.gov	54. Boulder Creek RV Resort	760-876-4243	118	All Year	3,800	22	FULL/DS/S/R/PRIVATE
*	55. Cottonwood Lakes	760-876-6200	13	June-Oct.	10,000	1	F/USFS
	56. Horseshoe Meadow 57. Cottonwood Pass	760-876-6200 760-876-6200	10 18	June-Oct. June-Oct.	10,000 10,000	1 1	NO RVS/H/USFS F/USFS
For Reservable Inyo	58. Olancha RV Park	760-764-0023	51	All Year	3,500	_	FULL/DS/S/R/PRIVATE
County Campgrounds	59. Fossil Falls	760-384-5400	11	All Year	3,300	14	BLM - Ridgecrest Field Office
www.reserveamerica.com	60. Panamint Springs	775-482-7680	60	All Year	2,000		FULL/PRIVATE
	61. Emigrant	760-786-3200	10	All Year	2,100	30	NO RVS/NPS
	62. Wildrose 63. Thorndike	760-786-3200 760-786-3200	6	All Year MarNov.	4,100 7,400	30 30	24'/NPS NO RVS/NW/NPS
CAMPGROUNDS OF	64. Mahogany Flat	760-786-3200	10	MarNov.	8,200	30	NO RVS/NW/NPS
	65. Stovepipe Wells	760-786-3200	190	10/15-5/10	0	30	DS/NPS
	66. Stovepipe Wells Resort	760-786-2387	14	<b>Zehlpkewi</b> ly Closed	0	30	C/S/FULL/A
MA	67. Mesquite Spring	760-786-3200	30		1,800	30	30°/DS/NPS
Mary Comments	68. Furnace Creek 69. Sunset	877-444-6777 760-786-3200	136 270	All Year 10/15-4/15	-196 -196	14 30	FULL/DS/NPS DS/NPS
The same	70. Texas Springs	760-786-3200	92	10/15-4/15	-196	30	35'/DS/NPS
1	71. Furnace Creek Ranch	760-786-2345	12	All Year	-196		40'/FULL/S/PRIVATE
COUNTY	72. Shoshone RV Park	760-852-4569	24	All Year	1,395		FULL/PRIVATE
	73. Tecopa Palms	760-852-4347	35	9/1-6/30	1,400		FULL/S/PRIVATE
he Other Side of California	74. Delight's Hot Springs Rsrt.	760-852-4343	57	All Year	1,429		FULL/S/PRIVATE

760-852-4377

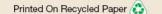
76. Tecopa Hot Springs Resort

238

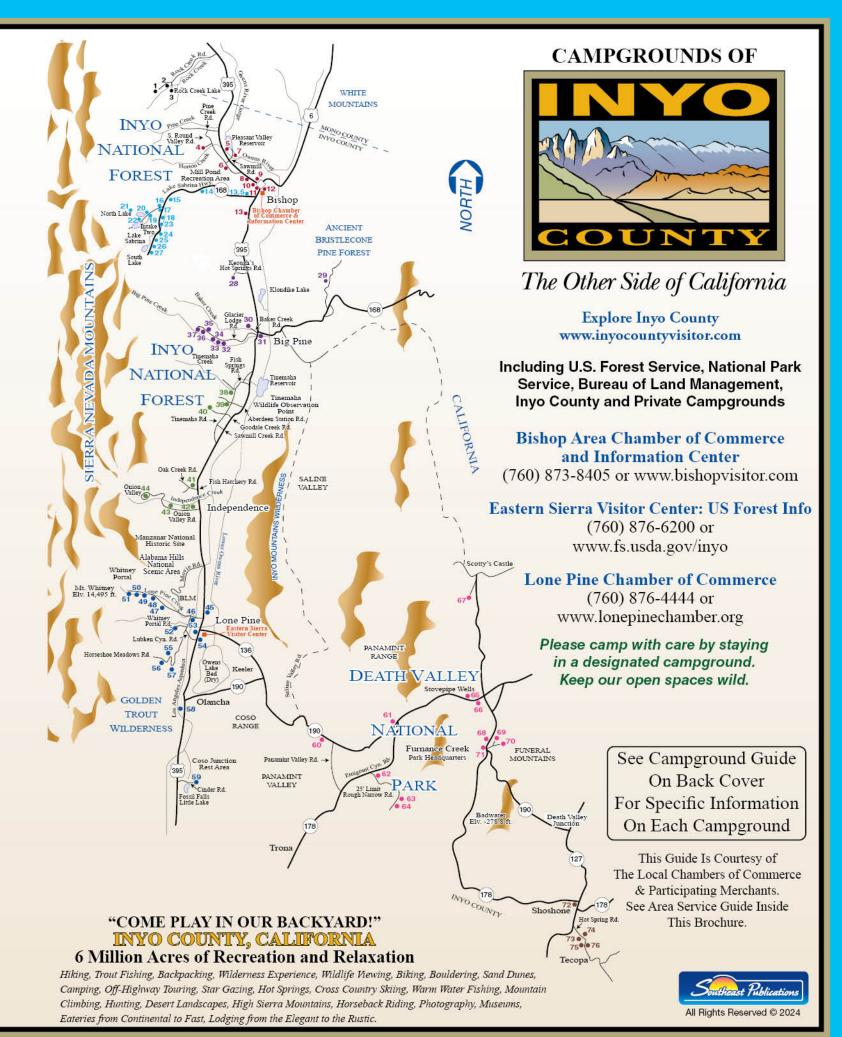
All Year


1,350

The Other Side of California 75. Tecopa Hot Springs DEATH VALLEY AND THE EASTERN SIERRA



E/S/GR/INYO CO/C





acres surround you with objects of pioneer life, including the original Slim Princess #9. Travel back in time and experience daily life.

OPEN MOST DAYS 10:00 AM TO 4:00 PM Off Hwy 6 at 200 Silver Canyon Road, Bishop Admission \$10 donation per adult (760) 873-5950

LawsRailroadMuseum@gmail.com



**Clean Restrooms, Great Fuel Prices** 

Friendliest staff and daily specials, stop in and say hi.

Convenience Store Next to Wanahaa Casino 760-872-1224

2750 N Sierra Hwy, Bishop CA, 93514







INYO MONO ASSOCIATION

FOR THE HANDICAPPED

Sierra Thrift Mall 7000 sq ft of Great Finds

Proceeds benefit IMAH's adults with developmental disabilities

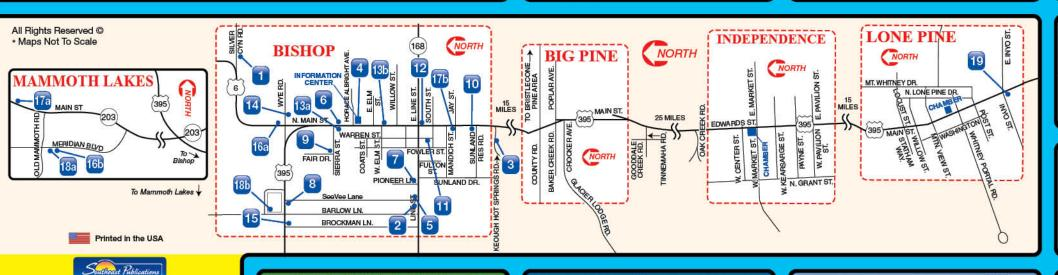
371 S. Warren St. . Bishop





HWY 395



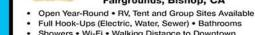












- · Showers · Wi-Fi · Walking Distance to Downtown
- · Horses are Welcome · Fishing and Hiking Nearby 40 Minutes to Mammoth Lakes
- 20 Minutes to Bishop Creek

760-873-8691

- (North Lake, South Lake, Lake Sabrina)
- 15 Minutes to Lake Crowley and the Owens Rive











